

BED ROOM 2.95X2.88

2.28X1.20 \square

| TERRACE |

PROPOSED THIRD FLOOR PLAN

ELEVATION

Built Up | Built Up

(Sq.mt.) | (Sq.mt.)

Area

15.99

0.00

Area

0.00

36.92 0.00 36.92

293.94 185.79 52.91

59.61 59.61

90.71 90.71

90.71 35.47

Block USE/SUBUSE Details

Block :A (RESI)

Floor

Name

Terrace

First Floor

Ground

Total:

Blocks

Number of Same

Floor

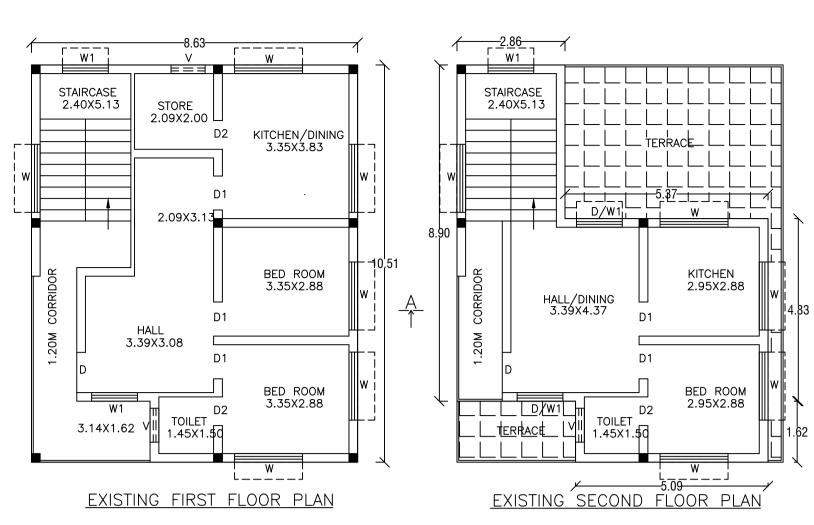
Total Built

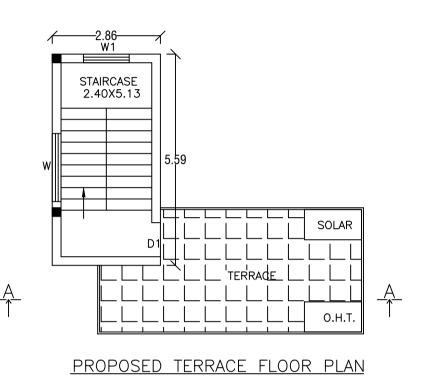
Up Area

(Sq.mt.)

15.99

STAIRCASE 2.40X5.13





UnitBUA Table for Block :A (RESI)

| FLOOR | Name | UnitBUA Type | Entity Type | UnitBUA Area | Carpet Area | No. of Rooms | No. of Tenement |
|----------------------|---------|--------------|-------------|--------------|-------------|--------------|--------------------|
| FIRST FLOOR PLAN | SPLIT 2 | FLAT | Existing | 81.67 | 59.95 | 6 | 1 |
| SECOND FLOOR PLAN | SPLIT 3 | FLAT | Existing | 94.77 | 79.39 | 4 | 1 |
| THIRD FLOOR PLAN | SPLIT 3 | FLAT | Proposed | 0.00 | 0.00 | 3 | 0 |
| Total: | - | - | - | 176.44 | 139.34 | 13 | 2 |

| Block | Type | Type | Area | Units | | Car | | |
|----------|-------------|-----------------------------|----------|-------|-------|------------|-------|-------|
| Name | туре | SubUse | (Sq.mt.) | Reqd. | Prop. | Reqd./Unit | Reqd. | Prop. |
| A (RESI) | Residential | Plotted Resi development | 50 - 225 | 1 | - | 1 | 2 | - |
| | Total : | | - | - | - | - | 2 | 2 |

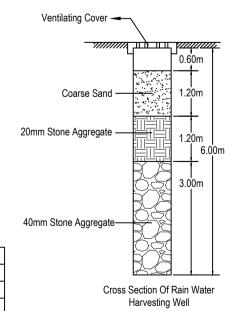
Parking Check (Table 7b)

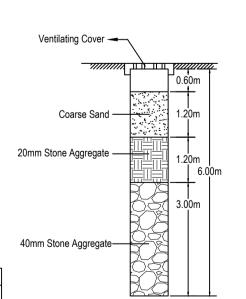
| Vehicle Type | Re | qd. | Achieved | | |
|---------------|-----|---------------|----------|---------------|--|
| verlicie rype | No. | Area (Sq.mt.) | No. | Area (Sq.mt.) | |
| Car | 2 | 27.50 | 2 | 27.50 | |
| Total Car | 2 | 27.50 | 2 | 27.50 | |
| TwoWheeler | - | 13.75 | 0 | 0.00 | |
| Other Parking | - | - | - | 27.74 | |
| Total | | 41.25 | | 55.24 | |

| Required Parking(Table 7a) | | | | | | | | |
|----------------------------|--------|----------|-------------------|----------------------|--------------------------|-------------------------|-----------------------------|--|
| | | Aroo | Lin | ito | | Cor | | |
| Type | SubUse | (Sq.mt.) | Reqd. | Prop. | Regd./Unit | Reqd. | Prop. | |
| | | | Type Sublice Area | Type Suhlise Area Un | Type Suhl Ise Area Units | Type Suhlise Area Units | Type Suhlise Area Units Car | |

FAR &Tenement Details

| Block | No. of Same Bldg | Built Up B | ilt Up Built Up ea Area | Proposed Built Up Area | Deduct Sq.mt. | tions (Are | ea in | Existing FAR Area (Sq.mt.) | Proposed FAR Area (Sq.mt.) | Total FAR Area (Sq.mt.) | Tnmt (No.) | Carpet Area other than |
|-----------------|---------------------|------------|----------------------------|------------------------------|------------------|------------|---------|----------------------------------|----------------------------------|-------------------------------|---------------|---------------------------------|
| | | | | (Sq.mt.) | StairCase | Void | Parking | (oq.m.) | Resi. | (04 | | Tenement |
| A (RESI) | 1 | 293.94 | 185.79 | 52.91 | 15.99 | 1.76 | 55.24 | 185.79 | 35.16 | 220.95 | 02 | 21.75 |
| Grand Total: | 1 | 293.94 | 185.79 | 52.91 | 15.99 | 1.76 | 55.24 | 185.79 | 35.16 | 220.95 | 2.00 | 21.75 |





SCHEDULE OF JOINERY:

| 01 001112111 | • | | |
|--------------|------------------------------------|---|---|
| NAME | LENGTH | HEIGHT | |
| D2 | 0.76 | 2.10 | |
| D1 | 0.90 | 2.10 | |
| D | 1.06 | 2.10 | |
| OF JOINERY | ' : | | |
| NAME | LENGTH | HEIGHT | |
| W3 | 0.90 | 1.20 | |
| W1 | 1.21 | 1.20 | |
| W | 1.80 | 1.20 | |
| | NAME D2 D1 D OF JOINERY NAME W3 W1 | NAME LENGTH D2 0.76 D1 0.90 D 1.06 OF JOINERY: NAME LENGTH W3 0.90 W1 1.21 | NAME LENGTH HEIGHT D2 0.76 2.10 D1 0.90 2.10 D 1.06 2.10 OF JOINERY: NAME LENGTH HEIGHT W3 0.90 1.20 W1 1.21 1.20 |

| \ - / | | •• | | • |
|------------|------------|-----------|--------|---|
| A (RESI) | D1 | 0.90 | 2.10 | 07 |
| A (RESI) | D | 1.06 | 2.10 | 01 |
| SCHEDULE | OF JOINERY | ': | | |
| BLOCK NAME | NAME | LENGTH | HEIGHT | NOS |
| A (RESI) | W3 | 0.90 | 1.20 | 05 |
| A (RESI) | W1 | 1.21 | 1.20 | 09 |
| A (RESI) | \\/ | 1.80 | 1 20 | 18 |

Approval Condition:

This Plan Sanction is issued subject to the following conditions:

1. Sanction is accorded for the Residential Building at 58, 7TH CROSS, GANGANAGARA NORTH , GANGA NAGAR, BANGALORE., Bangalore. a).Consist of 1Ground + 3 only.

2. Sanction is accorded for Residential use only. The use of the building shall not be deviated to any

3.55.24 area reserved for car parking shall not be converted for any other purpose. 4.Development charges towards increasing the capacity of water supply, sanitary and power main has to be paid to BWSSB and BESCOM if any.

5. Necessary ducts for running telephone cables, cubicles at ground level for postal services & space for dumping garbage within the premises shall be provided 6.The applicant shall INSURE all workmen involved in the construction work against any accident

/ untoward incidents arising during the time of construction. 7. The applicant shall not stock any building materials / debris on footpath or on roads or on drains. The debris shall be removed and transported to near by dumping yard.

8. The applicant shall maintain during construction such barricading as considered necessary to prevent dust, debris & other materials endangering the safety of people / structures etc. in & around the site.

9. The applicant shall plant at least two trees in the premises. 10.Permission shall be obtained from forest department for cutting trees before the commencement

a frame and displayed and they shall be made available during inspections.

of the work. 11.License and approved plans shall be posted in a conspicuous place of the licensed premises. The building license and the copies of sanctioned plans with specifications shall be mounted on

12.If any owner / builder contravenes the provisions of Building Bye-laws and rules in force, the Architect / Engineer / Supervisor will be informed by the Authority in the first instance, warned in the second instance and cancel the registration if the same is repeated for the third time. 13. Technical personnel, applicant or owner as the case may be shall strictly adhere to the duties and responsibilities specified in Schedule - IV (Bye-law No. 3.6) under sub section IV-8 (e) to (k). 14. The building shall be constructed under the supervision of a registered structural engineer. 15.On completion of foundation or footings before erection of walls on the foundation and in the case

of columnar structure before erecting the columns "COMMENCEMENT CERTIFICATE" shall be obtained. 16.Drinking water supplied by BWSSB should not be used for the construction activity of the building. 17. The applicant shall ensure that the Rain Water Harvesting Structures are provided & maintained in good repair for storage of water for non potable purposes or recharge of ground water at all times having a minimum total capacity mentioned in the Bye-law 32(a).

18.If any owner / builder contravenes the provisions of Building Bye-laws and rules in force, the authority will inform the same to the concerned registered Architect / Engineers / Supervisor in the first instance, warn in the second instance and cancel the registration of the professional if the same

19. The Builder / Contractor / Professional responsible for supervision of work shall not shall not materially and structurally deviate the construction from the sanctioned plan, without previous approval of the authority. They shall explain to the owner s about the risk involved in contravention of the provisions of the Act, Rules, Bye-laws, Zoning Regulations, Standing Orders and Policy Orders of

20.In case of any false information, misrepresentation of facts, or pending court cases, the plan sanction is deemed cancelled.

Special Condition as per Labour Department of Government of Karnataka vide ADDENDUM (HosadaagiHoodike) Letter No. LD/95/LET/2013, dated: 01-04-2013:

Applicant / Builder / Owner / Contractor and the construction workers working in the construction site with the "Karnataka Building and Other Construction workers Welfare Board"should be strictly adhered to

2. The Applicant / Builder / Owner / Contractor should submit the Registration of establishment and list of construction workers engaged at the time of issue of Commencement Certificate. A copy of the same shall also be submitted to the concerned local Engineer in order to inspect the establishment and ensure the registration of establishment and workers working at construction site or work place. 3. The Applicant / Builder / Owner / Contractor shall also inform the changes if any of the list of workers engaged by him.

4.At any point of time No Applicant / Builder / Owner / Contractor shall engage a construction worker in his site or work place who is not registered with the "Karnataka Building and Other Construction workers Welfare Board".

1.Accommodation shall be provided for setting up of schools for imparting education to the children o f construction workers in the labour camps / construction sites. 2.List of children of workers shall be furnished by the builder / contractor to the Labour Department

which is mandatory. 3. Employment of child labour in the construction activities strictly prohibited.

Note: Earlier plan sanction vide L.P No.

31/08/2019

4. Obtaining NOC from the Labour Department before commencing the construction work is a must. 5.BBMP will not be responsible for any dispute that may arise in respect of property in question. 6.In case if the documents submitted in respect of property in question is found to be false or fabricated, the plan sanctioned stands cancelled automatically and legal action will be initiated.

COLOR INDEX

PLOT BOUNDARY ABUTTING ROAD

PROPOSED WORK (COVERAGE AREA)

EXISTING (To be retained) EXISTING (To be demolished)



| AREA STATEMENT (BBMP) | VERSION NO.: 1.0.10 | |
|--|--|---------------------------|
| ANEA STATEMENT (BBMF) | VERSION DATE: 01/11/2018 | |
| PROJECT DETAIL: | | |
| Authority: BBMP | Plot Use: Residential | |
| Inward_No: BBMP/Ad.Com./EST/0632/19-20 | Plot SubUse: Plotted Resi developm | ent |
| Application Type: Suvarna Parvangi | Land Use Zone: Residential (Main) | |
| Proposal Type: Building Permission | Plot/Sub Plot No.: 58 | |
| Nature of Sanction: Addition or Extension | Khata No. (As per Khata Extract): 58 | |
| Location: Ring-II | Locality / Street of the property: 7TH GANGA NAGAR, BANGALORE. | CROSS, GANGANAGARA NORTH, |
| Building Line Specified as per Z.R: NA | | |
| Zone: East | | |
| Ward: Ward-032 | | |
| Planning District: 203-Malleswaram | | |
| AREA DETAILS: | | SQ.MT. |
| AREA OF PLOT (Minimum) | (A) | 126.29 |
| NET AREA OF PLOT | (A-Deductions) | 126.2 |
| COVERAGE CHECK | | · |
| Permissible Coverage area (7 | 75.00 %) | 94.73 |
| Proposed Coverage Area (71 | • | 90.7 |
| Achieved Net coverage area | (71.83 %) | 90.7 |
| Balance coverage area left (3 | 3.18 %) | 4.0 |
| FAR CHECK | | |
| Permissible F.A.R. as per zor | | 221.00 |
| Additional F.A.R within Ring I | and II (for amalgamated plot -) | 0.00 |
| Allowable TDR Area (60% of | Perm.FAR) | 0.00 |
| Premium FAR for Plot within I | mpact Zone (-) | 0.00 |
| Total Perm. FAR area (1.75) | | 221.0 |
| Residential FAR (15.91%) | | 35.1 |
| Existing Residential FAR (84. | 185.79 | |
| Proposed FAR Area | 220.9 | |
| Achieved Net FAR Area (1.7 | 5) | 220.9 |
| Balance FAR Area (0.00) | | 0.0 |
| BUILT UP AREA CHECK | | <u> </u> |
| Proposed BuiltUp Area | | 293.94 |
| Existing BUA Area | | |
| g . | | 185.79 |

Approval Date: 08/31/2019 7:57:05 AM

Payment Details

| Sr No. | Challan Number | Receipt Number | Amount (INR) | Payment Mode | Transaction Number | Payment Date | Remark |
|--------|---------------------|---------------------|--------------|--------------|-----------------------|--------------------------|--------|
| 1 | BBMP/16335/CH/19-20 | BBMP/16335/CH/19-20 | 735 | Online | 8975366507 | 08/29/2019 3:13:12 PM | - |
| | No. | | Head | Amount (INR) | Remark | | |
| | 1 | Scrutiny Fee | | | 735 | - | |

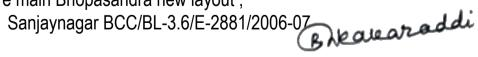
OWNER / GPA HOLDER'S SIGNATURE

OWNER'S ADDRESS WITH ID NUMBER & CONTACT NUMBER: Sri. B. SURESH KUMAR. & Smt. S. K. KAVITHA. NO-58, 7TH CROSS, GANGANAGARA NORTH, GANGA NAGAR



ARCHITECT/ENGINEER /SUPERVISOR 'S SIGNATURE

Rajashekhar Narayana Kakaraddi #4/1 2nd e main Bhopasandra new layout



PROJECT TITLE:

PLAN SHOWING THE PROPOSED EXI G.F ALTE, EXI F.F, S.F & PRO T.F RESIDENTIAL BUILDING AT SITE NO-58, 7TH CROSS, GANGANAGARA NORTH, GANGA NAGAR, WARD NO-20, BANGALORE. PID NO.98-32-58.

DRAWING TITLE:

1060809626-29-08-2019 02-22-06\$ \$34X40

EXI DRG

SHEET NO:

ASSISTANT DIRECTOR OF TOWN PLANNING (EAST

PROPERTY NO-12..

7.20M WIDE ROAD

SITE PLAN(Scale - 1:200)

is deemed cancelled.

BBMP/Ad.Com./EST/0632/19-2(subject to terms and

The modified plans are approved in accordance with the acceptance for

approval by the Assistant director of town planning (EAST) on date:

Vide Ip number:

conditions laid down along with this modified building plan approval.

Validity of this approval is two years from the date of issue.

—5.18(34[']0")**—**

BHRUHAT BENGALURU MAHANAGARA PALIKE

Block Land Use Block Name Block Structure Block Use Block SubUse Category A (RESI) Bldg upto 11.5 mt. Ht. R Residential

FOUNDATION AS PER

SOIL CONDITION

FAR Area

(Sq.mt.)

0.00

0.00

0.00

55.24

55.24

0.00

0.00

59.61

90.71

35.47

185.79

Deductions (Area in Sq.mt.)

StairCase Void Parking

0.00 1.76

0.00 0.00

15.99 1.76

Total: 293.94 185.79 52.91 15.99 1.76 55.24 185.79 35.16 220.95 02

0.00

FAR Area

(Sq.mt.)

35.16

35.47

220.95

00

00

21.75

(Sq.mt.)

Resi.

35.16

0.00

0.00

35.16

SECTION ON AA